

Calgary's Traffic Management Centre A Step Towards AI and Machine Learning

Sameer Patil, Traffic Leader, TMC City of Calgary



Next-Gen TMC (2015-2018)







Purpose

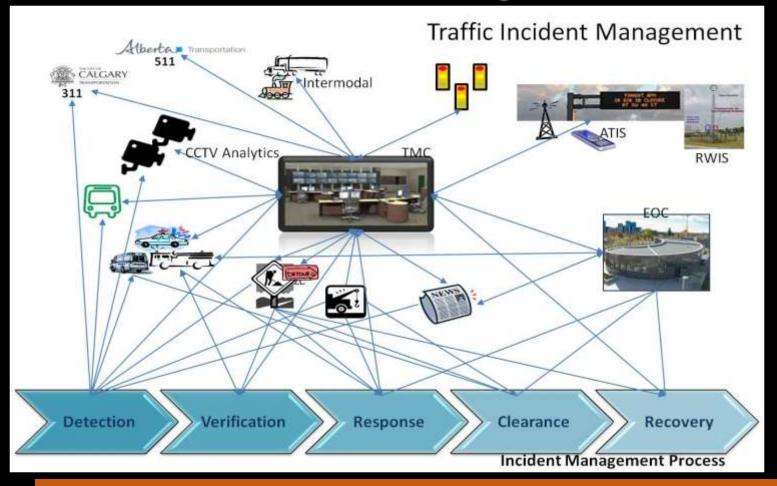
> To have a centralized traffic management centre for Calgary to:

- Manage and monitor traffic flow
- Manage traffic incidents and resulting congestion
- Provide Traveler information





Our Traffic Incident Management Process



Key to effective traffic incident management is the capability:

- to collect reliable and timely traffic information
- of real-time identification and verification of incidents



Incident Detection-911 CAD Database

• Phone Call (2005-2011)





Incident Detection-911 CAD Database

• iNETViewer (2012-2016)

INTERGRAPH	I/NetViewer	Search	ch: Enter ID#	GO>								149952 [[Logoff] Help
Main	Events 🐱	Units 🗸	Messages 🗸	Lineups 🗸	Inquiry 🗸	Configure 🖌							
	566 - 29B05 - Tra RY PT SE CALGAR		is - Unknown s	status/other codes	s N/A								
Overview	Chronology	Event Unit	View Map	Event Details									📑 Print Page
EVENT INF	ORMATION - F20	018049566	Actions > Creat	ate New Event >									18/MAY/24
Event Type	e Event	t ID	Priority S	Status Source	ce DGroup	Case Num	nbers	Di	isposition Code	Terminal	Dup	No.	Calltaker ID
29805	F201804	49566	4	A ANI/ALI	LI FCALG	F2018049	9566			pipsccompsc	c2		14
Agency	NFORMATION Priority DGro		Area	Added	Dispatched		Closed (Close ID	Close Terminal	Event ID	Primary Unit	Situation	Comments
FCALGARY	4 FCAL	ALG 100000) FCALG 1	18/May/24 10:45:59	18/May/24 10:46:53	O Agency Specific	c	j.	LOCATION INFORM	F2018049566			
Add remarks							Add		30 QUARRY PT SE CALG	ARY			
~AHS(EMS): ~AHS(EMS): ~AHS(EMS): ~AHS(EMS):	00010 ** LOI search complete ^***SELECT AND RECO ^AFRRCS Received on - Caller Relationship: 3rd Problem: CAR ACCIDEN ** Event Type changed	OMMEND INITIATE n 4112402 : 10.174.3 nd party ENT - HIT A TREE	red*** 4.35.47	2018-05-24 10:45:54			~		X-STREET 1: QUARRY WY X-STREET 2: Location Choices	Y SE			
See more rema	arks					Show system	n remarks			L.C.		112	

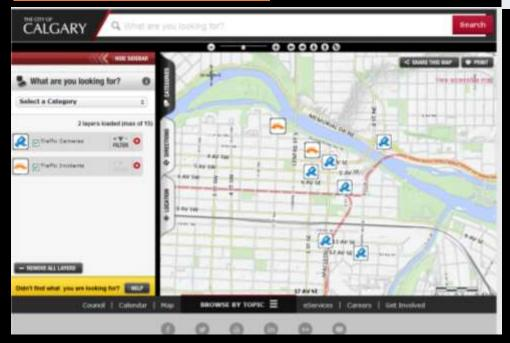


• Twitter

Traveler Information

Traffic Advisory Radio 106.5 FM







Dynamic Message Signs (DMS)

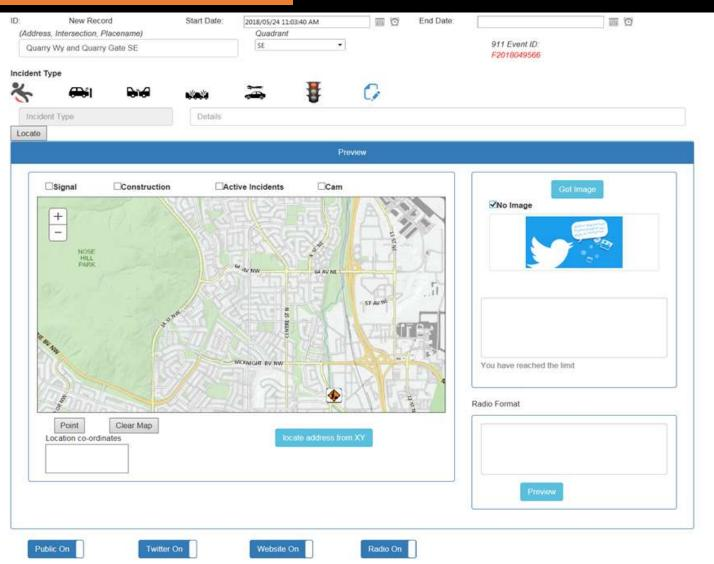


Single Incident Portal

• Direct Feed(2017)

藘

Calgary

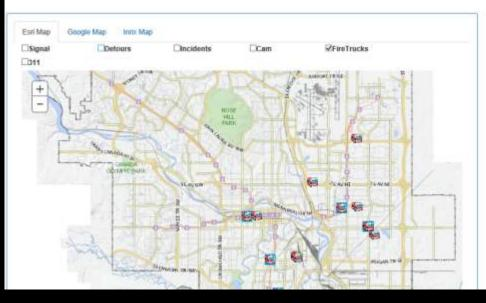




311 And Fire Truck location Integration

911 Events

New Events (0)	Active Events ()	Closed Events (CO)	Search	OPS Data (All Ev	CPS Data (All Events)					
ID	Address			Code	Time	CFD Arrival Time	^			
F2018054703	23 AVE and BARLOW	TR NE	71801	11:08	11:13	1				
F2018054675	5 ST and 4 AVE SW		71	10.04	NA					
F2018054674	5 ST and 4 AVE SW			77002M	10.04	10.07				
F2018054641	CENTRE ST and MCR			77801	858	9.04				
F2018054621	11 AVE and 1 ST SW			77C02	8.34	8:38				
#2018054615	ANDERSON RD and	I4 ST SW		290021	8.25	MA				
F2018054606	39 AVE and 27 ST NE			77002	8 18	8:23				
F2018054601	Unknown and 10 AVE	SW		77C02	8:10	8.20	~			
<							5			





Address:

5 ST and 4 AVE SW

EST:

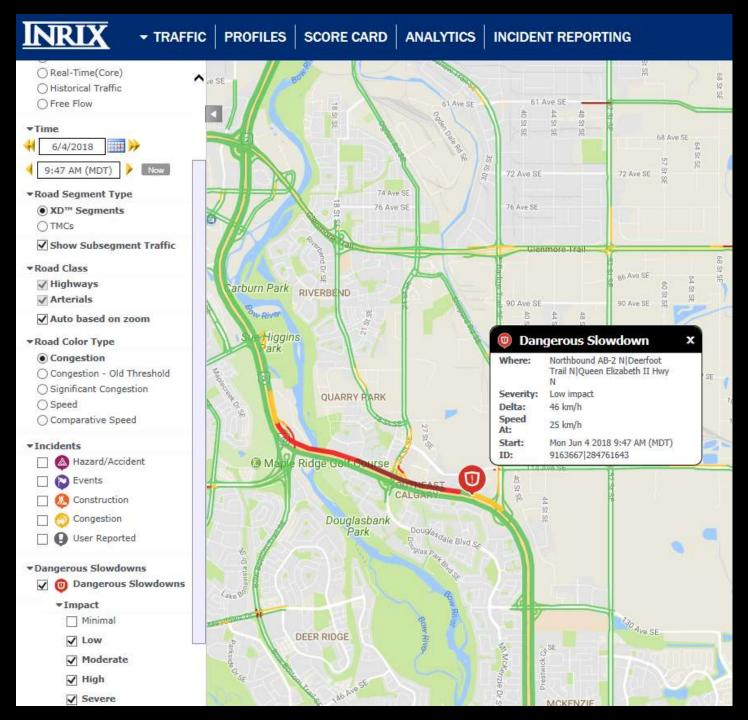
SPECIAL ADDRESS COMMENT: ***NUMBER OF FLOORS = 22 ***

BUS CITY OF CALGARY 911 4032969199 CALGARY POLICE 4032969197 AHS METRO CALGARY 1 4037779740 MVC - TRANSFERRED CALLER TO EMS, CALLER ALSO STATED THERE IS 'A BIT OF A FIRE UNDER THE VEHICLE' Problem: CAR ACCIDENT - VEH ON FIRE



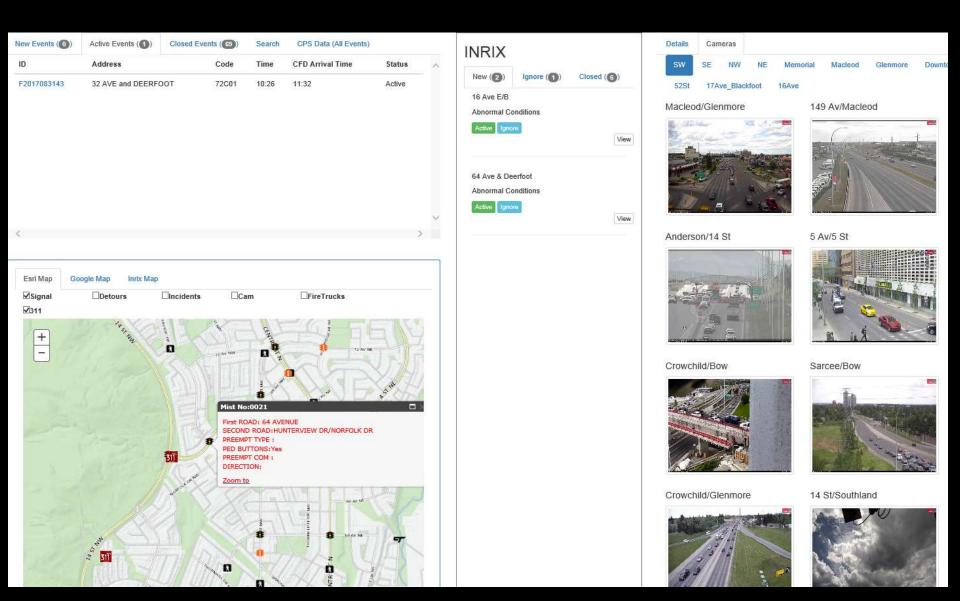
INRIX Data

Dangerous Slowdown API Integration





INRIX Data Integration



TMC Work Flow Management System

黴

Calgary

- C O Not secure atismc.coc.ca/Secure/DashBoar	d.aspe#			x 9 0 4 6 C 0 0 0 0 0
🕴 Apps 🔹 Bookmarks 🧾 City of Calgary Boo 🧕 Regular Book	marks 🛐 Facebook an	Welcome to ATE O # ATE INvestor Como 🧧 WOW 🕉 0	ernes with Gold - 🛯 🚸	Filth Dashtiment 💣 Filth/TMS tracking - 🧧 Weak Spot Buildes - 📼 📋 Other bookin
TMC Workflow Management System Recording Timings (2005) Flatts (2007) Was Message Active Incidents (1) Capacit modemia (12) 211 (2006)	114C D (9) 174	10.7.00) - 1011 Occeder Maria - Tanán completend(204)		incidents other 217 An
Time Address		Details	10	Last 24 hours
14:50 Castleridge Boulevard and Westwinds Drive NE		Two vehicle incident.	30006	8 4 4 5 6 7 8 9 10 10 10 10 10 12 13 14 H H H H H H H H H H H H H
Tasks	-	Monitoring	-	Techs Digension Cherniche Ala
Int. 210 2018-05-04 DMB	Timings	Tet. 219 2018-06-04 DMB	Timings	Hessages
These timings are ready to install and are saved in the TMC	100	These timings are ready to install and are saved in the TMC	Links.	
Tuider. Start Dute: 4/6/2018 14:30	Expired	Tuider. End Date: 4/6/2018 21:00	Expired	
Assigned to:THC Tech Medium	Complete	Assigned to:THC Tech (Medium)	Center	
Monitor 58 & NB on 36 St at Algort Tr NE	Other	INT_465 timings	Timings	
Due to road dusure on Hotis Tr btw 80-104 Ave which is	1 miles	Piease Install timings for Int_466 2018-06-04 DMB	a second	
scheduled end at 6 PM June 2. Peiase monitor SB 6 Nil traffic along 36 St using ATT east side camera, esp during AM K tW peak. Start Date: 28/5/2018 15:00	Constitute.	End Date: 4/6/2018 19:00 Assigned to:THC Tech (Medium)	Complete.	
Assigned to/THC Tech (Hedium)		D(T_205 timings	Timingn	
	14 Martin	Peace install timings for INT_255 2018-06-04 Maxtime End Date: 4/6/2018 19:00	New	
INT_466 timings Plazas install timings for Int_466 2018-06-04 DMB Start Date: 4/6/2018 12:00	Timingu	Autigned to: THC Tech (Hedium)		
Assigned to:THC Tech (Heatline)	Complete			



- ATIS Enhancement realized 80 % reduction in the Incident response time from TMC.
- Reduced potential for manual errors
- Automated process added huge efficiencies

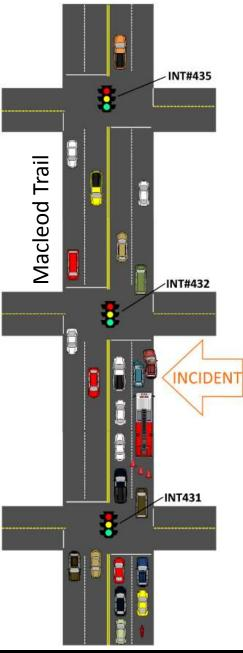


What is Next?



Automated Incident Plan Activation

New Events (0)	Active Events (1)	Closed Events (9) Sea	rch CPS Data	(All Events)			INRIX		
ID	Address	Coc	le Tim	e CFD Arriva	al Time	Status	^	E		
F2017083143	32 AVE and DEERF	OOT 720	01 10:2	6 11:32		Active		New (2) 16 Ave E/B	Ignore (1)	Closed (6)
								Abnormal Co	onditions	
								Active	re	View
								64 Ave & De	erfoot	
								Abnormal Co	onditions	
							~	Active Igno	re	View
<						>				
Esri Map Goo	ogle Map Inrix Map									
⊠Signal ⊠311	Detours	Incidents	Cam	FireTr	ucks					
⊻311	1. A			5-16		15.				
+	TA ST REAL	1200	1-1-	•	72 AV 145	112				
<u> </u>				177		FLF				
				ANY N		A ME				
			Do	you wan	t to ext	end NB	Ma	cleod Tra	il by 30s	ec?
er a					INT #	431 int	0 61	1 Plan		
		311				432 int				
		a car in the			INT #	435 int	:0 61	1 Plan		
		11 55	Ignc	ore					A	pply
			94							
33	to 1				30 AV N8	7				
Lel.	2 31	TINK		11/17						
3				Marcan Con	NIR	A P				





Thank You!